## TBD Gawanv Court Unit #L32A/U19, Brevard, North Carolina 28712

TBD Gawanv Court Unit #L32A/U19, Brevard, North Carolina 28712

3911524 Category: MLS#: County: Transylvania Status: CLOSD City Tax Pd To: **No City Taxes Paid** 

Subdivision: Connestee Falls

Zoning Spec: None

Parcel ID: 8593-00-1156-000

Legal Desc: U19 L032 Gawanv CT

Apprx Acres: 0.73

Lot Desc: Private, Wooded Lots/Acres/Farms

Tax Val: \$20,000

List Price: \$35,000 Closed Price: \$29,000

Complex: Zonina:

Deed Ref: 20/477

Apx Lot Dim:

General Information School Information

Unspecified Type: Lot Elem: Can Divide?: No Middle: Unspecified \$/Acres: \$39,726.03 High: Unspecified Levels.

Land Information Utility/Plan Information 0.73 Sewer:

Lease Considered: No

Apprx Acres: **Private Sewer** Acres Cleard: **Community Well** Water: Acres Wood:

Min SF to Bld: 1,500 Dwellings: No Prop Found: Beds Septic: N/A

Rd Frontage:

Lot Desc: Private, Wooded

Restrictions: Architectural Review, Manufactured Home Not Allowed,

Lake/Wtr Amen: Lake, Paddlesport Launch Site -

Community

**Short Term Rental Allowed, Square Feet** 

Additional Information

Prop Finance: Cash

Seller owned for at least one year Ownership: Spcl Cond: None

Rd Respons:

**Privately Maintained Road** 

**Features** 

Lot Description: Private, Wooded

Waterbody Nm:

Fixtures Exclsn: No Basement Dtls: Foundation: Fireplaces: N/A

Security Feat: **Community Security Service** Inclusions: Suitable Use: Residential Fire Sprinkler:

**Underground Utilities** Utilities: Exterior Feat: Other - See Remarks

Comm Feat: Club House, Dog Park, Fitness Center, Gated Community, Golf Course, Outdoor Pool, Picnic Area,

Playground, Tennis Court(s), Walking Trails

**Association Information** 

Subject to HOA: Required Subi to CCRs: **HOA Subi Dues:** Mandatory Yes **CFPOA HOA Mangemnt:** HOA Phone: 828-885-2001 Assoc Fee: \$2142/Annually

HOA Email: cfpoa@comporium.net HOA 2 Email:

**Remarks Information** 

Public Rmrks: Build you dream home on these two combined lots. Easy build with basement or walk out crawl. Private lots

back up to green space. House to the left is on 3 lot, house to the right has buffer between the lots. You will enjoy plenty of privacy. Close to East Fork Gate and amenities. Come explore beautiful Connestee Falls. Golf course, parks, lakes, playground, wellness center, tennis, bocce and pickle ball courts. Live where you play!!

Directions: East for Gate, First right on Usdasdi, 2nd left on Gawanv. Lots are just past 29 Ganwanv.

**Listing Information** 

DOM: 257 CDOM: 711 Closed Date: 08/16/2023 12:00:0Slr Contr: \$0 \$29,000 06/20/23 DDP-End Dt: UC Dt: 08/18/2023 Closed Price: 314 LTC:

> ©2023 Canopy MLS. All rights reserved. Information herein deemed reliable but not guaranteed. Generated on 09/01/2023 12:24:53 PM The listing broker's offer of compensation is made only to participants of the MLS where the listing is filed

MLS#: **3911524** 

TBD Gawanv Ct Unit #L32A/U19, Brevard, NC 28712

Price: **\$29,000** 







## Lot 12 Silver Maple Trail Unit #12, Brevard, North Carolina 28712

Lot 12 Silver Maple Trail Unit #12, Brevard, North Carolina 28712

MLS#: 3585042 Category: Lots/Acres/Farms County: Transylvania

Status: CLOSD City Tax Pd To: **No City Taxes Paid** Tax Val: \$40,000 Complex:

Subdivision: Round Mountain Falls

Zoning Spec: None None Zonina: 381-850 Parcel ID: 8540-69-9311-000 Deed Ref:

Legal Desc: **L12 ROUND MOUNTAIN FALLS** 

Apprx Acres: 3.55

Apx Lot Dim:

Creekfront, Level, Sloped, Stream/Creek, Views, Waterfall, Wooded Lot Desc:

2000-2500 ft. Elevation:

General Information School Information

Elem: Unspecified Type: Lot Can Divide?: No Middle: Unspecified \$8,422.54 Unspecified \$/Acres: High:

Levels:

and Information Utility/Plan Information Septic Needed Apprx Acres: 3.55 Sewer: Acres Cleard: Water: Well Needed

Acres Wood: Min SF to Bld: 1,400 Dwellinas: No Prop Found: Beds Septic:

Rd Frontage:

Lot Desc: Creekfront, Level, Sloped, Stream/Creek, Views, Waterfall,

List Price: \$29,900 Closed Price: \$29,900

Wooded

Restrictions: **Architectural Review, Modular Not Allowed** 

Lease Considered: No

Additional Information

Prop Finance: Cash, Construction Perm Loan, Conventional

Ownership: Seller owned for at least one year

Spcl Cond:

Rd Respons: **Privately Maintained Road** 

**Features** 

Lot Description: Creekfront, Level, Sloped, Stream/Creek, Views, Waterfall, Wooded

Waterbody Nm: Lake/Wtr Amen: Covered Structure

View: Mountain(s), Year Round Doors: Fixtures Exclsn: No Basement Dtls:

Construct Type: Site Built Accessibility: Road Surface: **Paved** Patio/Porch: Roof: Other Structure: None

Suitable Use: Residential Fire Sprinkler:

**Underground Utilities** Utilities:

Comm Feat: Gated Community, Lake Access, Pond, Recreation Area, Walking Trails

**Association Information** 

Subject to HOA: Required Subj to CCRs: Yes HOA Subi Dues: Mandatory **HOA Mangemnt: HOA Phone:** Assoc Fee: \$900/Annually

**Remarks Information** 

Year round Mountain View lot with 2 creeks on the property. This is one of the most level lots in the area Public Rmrks:

allowing for an easy build site. This lovely mountain community offers walking trails, a community pond and pavilion and multiple large waterfalls just a short hike away. Experience the beauty and tranquil surrounding in the heart of the Blue Ridge Mountains. The property is priced well below tax appraised value. Gate code

required no drive byes.

Directions: From Brevard take 64 West to left on Frozen Creek rd. at the end take a right on Old Toxaway rd. Round

Mountain Falls will be on your left. (Gate Code Required). Once through the gate take a right on Silver Maple

Trail. Lot will be at the end on the left. (no Sign).

**Listing Information** 


DOM: CDOM: Closed Date: 08/17/2023 12:00:0Slr Contr: 1,169 1,171 \$0 UC Dt: 04/29/23 DDP-End Dt: 08/10/2023 Closed Price: \$29,900 LTC: 1,296

> ©2023 Canopy MLS. All rights reserved. Information herein deemed reliable but not guaranteed. Generated on 09/01/2023 12:24:53 PM The listing broker's offer of compensation is made only to participants of the MLS where the listing is filed

MLS#: 3585042

Lot 12 Silver Maple Trl Unit #12, Brevard, NC 28712

Price: \$29,900

















# Lot 53 New Castle Road Unit #53, Brevard, North Carolina 28712

Lot 53 New Castle Road Unit #53, Brevard, North Carolina 28712

MLS#: 3869892 Category: Lots/Acres/Farms

Status: CLOSD City Tax Pd To: **No City Taxes Paid** 

Subdivision: Chasewood

Zoning Spec: None Zonina: Parcel ID: 8574-54-9312-000

Legal Desc: S2 P1 L53 NEW CASTLE RD 1.71

Apprx Acres: 1.70

Lot Desc: Paved, Sloped Elevation: 2000-2500 ft.

County: **Transylvania** Tax Val: **\$65,000** 

Complex:

List Price: \$52,000 Closed Price: \$47,500

None 689/177 Deed Ref:

Apx Lot Dim:



School Information General Information Elem: Type: Lot

Unspecified Can Divide?: No Middle: Unspecified Unspecified \$/Acres: \$27,941.18 High:

Levels:

Land Information Utility/Plan Information Apprx Acres: Sewer: Sentic Needed Acres Cleard: Water: Well Needed

Acres Wood: Min SF to Bld: 1,600 Dwellinas: No Prop Found: Beds Septic:

Rd Frontage: **Private Road** Lot Desc: Paved, Sloped

Architectural Review, Manufactured Home Not Allowed, Restrictions:

Site Built

Modular Not Allowed, Square Feet

Lease Considered: No

Additional Information

Prop Finance: Cash, Construction Perm Loan, Conventional

Ownership: Seller owned for at least one year

Spcl Cond:

Rd Respons: **Privately Maintained Road** 

**Features** 

Lot Description: Paved, Sloped

View: Winter Doors:

Fixtures Exclsn: No Basement Dtls: Accessibility: Construct Type:

**Private Road** Exterior Cover: Road Frontage: Patio/Porch: Road Surface: **Paved** Roof: Other Structure: None

Suitable Use: Residential

**Underground Utilities** Utilities:

**Association Information** 

Subj to CCRs: Subject to HOA: Required Yes HOA Subj Dues: Mandatory HOA Mangemnt: HOA Phone: 843-860-3654 Assoc Fee: \$800/Annually

HOA Email: president@chasewoodpoa.com HOA 2 Email:

**Remarks Information** 

Located less than 10 minutes from downtown Brevard. This 1.7 acres lot is located in Chasewood Public Rmrks: Subdivision. The property has the potential for mountain views with some additional clearing. There is a

gentle slope and a roughed in driveway. Expired 3 bedroom septic permit on file. This lot has ample road frontage and sits up above the community paved road. Chasewood is a lovely community with a minimum build size of 1,600 sq ft. The Annual POA does are \$800 a year. There is public access to the French Broad River just down the road form the entrance of the subdivision. If you are looking for a lot with a gentle build

Fire Sprinkler:

site in community of nice homes look no further.

Directions: From Brevard take 64 W. and continue straight on Country Club rd. Take a right on South Country Club Rd.

Continue till stop sign. Take a left on Island Ford rd to your first right into Chase wood Subdivsion. Take your first left inside the subdivision on Coventry Drive. Take a right on Londonderry Dr. Turn Right on New Castle

Rd. Lot will be last lot on your right be fore South Hampton.

**Listing Information** 

08/04/2023 12:00:0Slr Contr: DOM: 296 CDOM: 884 Closed Date: UC Dt: 04/13/23 DDP-End Dt: 07/28/2023 Closed Price: \$47,500 409

> ©2023 Canopy MLS. All rights reserved. Information herein deemed reliable but not guaranteed. Generated on 09/01/2023 12:24:53 PM The listing broker's offer of compensation is made only to participants of the MLS where the listing is filed.

MLS#: 3869892

Lot 53 New Castle Rd Unit #53, Brevard, NC 28712


Price: **\$47,500** 

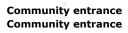






Community entrance Community entrance













Community entrance Community entrance

#### L035 Frazier Road Unit #C35, Brevard, North Carolina 28712

L035 Frazier Road Unit #C35, Brevard, North Carolina 28712

MLS#: 4005878 Category: Lots/Acres/Farms County: Transylvania

Status: **CLOSD** City Tax Pd To: No City Taxes Paid Tax Val: \$35,000

Subdivision: Sherwood Forest

Zoning Spec: PUD Zonina: **PUD** Parcel ID: 8592-95-0227-000 Deed Ref: 417/1 Legal Desc: **S C L035 FRAZIER RD** 

Apprx Acres: 0.86 Apx Lot Dim: 130X256

Green Area, Open Lot, Paved, Private, Rolling Slope, Sloped, Trees Lot Desc:

2500-3000 ft. Elevation:

General Information School Information Elem: **Brevard** Type: Lot Can Divide?: No Middle: **Brevard** \$63,953.49 \$/Acres: High: **Brevard** 

Complex:

Levels:

Land Information Utility/Plan Information Septic Needed Apprx Acres: 0.86 Sewer: **Public Water** Acres Cleard: 0.00 Water:

Acres Wood: 0.86 Min SF to Bld: 1,100 Dwellings: No Prop Found: Beds Septic:

Rd Frontage: **Private Road** 

Lot Desc: Green Area, Open Lot, Paved, Private, Rolling Slope, Sloped,

List Price: \$55,000 Closed Price: \$55,000

Trees

Restrictions: Architectural Review, Manufactured Home Not Allowed,

Modular Not Allowed, Square Feet

Additional Information

Lease Considered: No Prop Finance: Cash

Ownership: Seller owned for at least one year

Spcl Cond: None

Rd Respons: **Privately Maintained Road** 

**Features** 

Lot Description: Green Area, Open Lot, Paved, Private, Rolling Slope, Sloped, Trees Waterbody Nm: Lake/Wtr Amen: Dock - Community, Pier - Community

Mountain(s) Doors:

View: Fixtures Exclsn: No

Basement Dtls:

Exterior Cover: Road Frontage: Private Road/178 Road Surface: Paved

Patio/Porch:

Roof: Other Structure: None Other Equipmnt: Horse Amenities: None Suitable Use: Residential Fire Sprinkler:

Utilities: Cable Available, Satellite Internet Available, Underground Utilities

Club House, Dog Park, Golf Course, Lake Access, Outdoor Pool, Picnic Area, Playground, Pond, Putting Comm Feat:

Green, Recreation Area, RV/Boat Storage, Tennis Court(s), Walking Trails, Other

**Association Information** 

Subj to CCRs: Yes Subject to HOA: Required HOA Subj Dues: Mandatory **HOA Mangemnt: SFHA** HOA Phone: 8282267267 Assoc Fee: \$616/Annually

HOA Email: info@sherwoodforestnc.com HOA 2 Email:

Yes/1500 Spc Assess Cnfrm:

**Remarks Information** 

A gently sloping, easy to build lot filled with rich hardwood trees, rhodos, mountain laurels and ferns. Its .86 Public Rmrks:

acre rectangular lot extends 356' deep with 130' of road frontage. Members enjoy five lakes, 25 miles of community maintained trails with meandering streams and gentle waterfalls, unique native gorgeous vegetation, heated Junior Olympic swimming pool, tennis courts, 18 hole par 3 golf course, and a community garden. Approximately 50% of Sherwood Forest is Green Area. We also have nature walks, lecture series, and sometimes square dances in the Robin Hood Barn. Sherwood Forest, a 1000 acres mountain development committed to environmental preservation, is approximately 45 minutes from both Greenville SC

and Asheville NC airports and about 9 miles to Dupont Forest. 10 minutes from Brevard. Great opportunity.

Call now!

Directions: From Brevard take Hwy 276 approximately 8 miles to 2nd Sherwood Forest entrance, turn right on Cardinal

Rd and follow to Frazier, turn left and look for sign on the right.

**Listing Information** 49 48 CDOM:

Closed Date: DOM: 08/28/2023 12:00:0Slr Contr: \$0 DDP-End Dt: 07/15/2023 UC Dt: 04/18/23 Closed Price: \$55,000 ITC: 180

> ©2023 Canopy MLS. All rights reserved. Information herein deemed reliable but not guaranteed. Generated on 09/01/2023 12:24:53 PM The listing broker's offer of compensation is made only to participants of the MLS where the listing is filed

MLS#: 4005878

L035 Frazier Rd Unit #C35, Brevard, NC 28712

Price: **\$55,000** 

## 53R High Hemlock Trail, Brevard, North Carolina 28712

53R High Hemlock Trail, Brevard, North Carolina 28712

4048846 Category: MLS#: Lots/Acres/Farms County: Transylvania

City Tax Pd To: Status: **CLOSD** No City Taxes Paid Tax Val: **\$50,000** 

Subdivision: Mountain Brook

Zoning Spec: RES Parcel ID: 8574-96-0665-000

**L 53R HIGH HEMLOCK TRAIL 1.02** Legal Desc:

Apprx Acres: 1.02 Lot Desc: Wooded

List Price: \$90,000 Closed Price: \$85,000

Complex:

Zonina: **RES** 1069/700 Deed Ref:

Apx Lot Dim:

**General Information** School Information Type: Lot Elem: Brevard Can Divide?: Middle: **Brevard** 

\$/Acres: \$83,333.33 High: **Brevard** 

Levels:

Land Information Utility/Plan Information Apprx Acres: Sewer: Septic Needed Acres Cleard: Water: Well Installed

Dwellings:

Beds Septic:

Acres Wood: Min SF to Bld: 1,600

Prop Found: Rd Frontage:

Lot Desc: Wooded

Restrictions: **Architectural Review** 

Additional Information

Cash, Conventional Lease Considered: No Prop Finance:

Ownershin: Seller owned for at least one year Spcl Cond: None

Rd Respons: **Privately Maintained Road** 

**Features** 

Lot Description: Wooded

Basement Dtls: Fixtures Exclsn: No. Patio/Porch: Road Surface: Paved Suitable Use: Residential Fire Sprinkler:

**Association Information** 

Subject to HOA: Required Subj to CCRs: Yes **HOA Subj Dues:** 

HOA Mangemnt: HOA Phone: Assoc Fee: \$853/Annually

**Remarks Information** 

Public Rmrks: Level lot in a premier mountain community in Brevard. Mature hardwoods and rhododendron make you feel

tucked into the woods yet you are only 10 minutes away from downtown. This lot has an active 3 BR septic and well permit on file and do not expire until 2027. Topo survey completed as well. With these being completed, it can save you several months on your construction timeline. Brevard is well known for Pisgah

National Forest, Dupont State Forest and the famous Music Center. Come live where you play!

Directions: From downtown Brevard take 64 W and stay straight on Country Club Rd. Right on South Country Club Rd.,

right into Mountain Brook. Stay straight on Mountain Brook Trail. Take left onto High Hemlock. Vacant lot wil

be on the left marked with #53.

**Listing Information** 

DOM: CDOM: 21 Closed Date: 08/23/2023 12:00:0Slr Contr: **\$0** UC Dt: 08/01/23 DDP-End Dt: **08/16/2023** Closed Price: \$85,000 LTC: 41

> ©2023 Canopy MLS. All rights reserved. Information herein deemed reliable but not guaranteed. Generated on 09/01/2023 12:24:54 PM The listing broker's offer of compensation is made only to participants of the MLS where the listing is filed.

53R High Hemlock Trl, Brevard, NC 28712

Price: **\$85,000** 

MLS#: 4048846

#### Turkey Pen Road, Hendersonville, North Carolina 28759-2876

Turkey Pen Road, Hendersonville, North Carolina 28759-2876

MLS#: 4043604 Category: Lots/Acres/Farms

County: Transylvania Status: **CLOSD** City Tax Pd To: No City Taxes Paid Tax Val: \$228,480 Complex:

Subdivision:

Zoning Spec: MU Parcel ID: 9519-15-3700-000 + more

**HWY 280 OFF, TURKEY PEN RD** Legal Desc:

Apprx Acres: 10.00

Apx Lot Dim:

Zonina:

Deed Ref:

Creekfront, Hilly, Level, Private, Steep Slope, Stream/Creek, Trees, Wooded Lot Desc:

**General Information** School Information Unspecified Elem:

Type: Acreage Can Divide?: \$/Acres:

None

315-627

\$15,000.00

Middle:

Unspecified High: Unspecified

No

List Price: \$150,000 Closed Price: \$150,000

Levels:

Land Information Utility/Plan Information Apprx Acres: 10.00 None Sewer: Acres Cleard: Water: None 10.00

Acres Wood: Min SF to Bld: 0 Prop Found:

Beds Septic: State Road

Rd Frontage:

Lot Desc: Creekfront, Hilly, Level, Private, Steep Slope, Stream/Creek,

Dwellings:

Trees, Wooded

Restrictions: No Restrictions

Additional Information

Prop Finance: Cash Lease Considered: No Ownershin: Seller owned for at least one year

Spcl Cond: None

**Publicly Maintained Road** Rd Respons:

Addl Parcels: 9519163095

Lot Description: Creekfront, Hilly, Level, Private, Steep Slope, Stream/Creek, Trees, Wooded

Waterbody Nm: Creek

Fixtures Exclsn: No

Exterior Cover:

Gravel Road Surface:

Roof: Other Equipmnt:

Residential Suitable Use:

Comm Feat:

Subject to HOA: None

Spc Assess Cnfrm: Nο

**Features** 

Lake/Wtr Amen: None

Basement Dtls:

Road Frontage: State Road

Patio/Porch:

Other Structure: None Horse Amenities: None

Fire Sprinkler:

**Association Information** 

Subj to CCRs: No HOA Subj Dues: No

Prop Spc Assess: No

**Remarks Information** 

A once in a lifetime opportunity to own un-restricted land right down the road from the Turkey Pen Trailhead Public Rmrks:

in Mills River, NC? This 10 acre parcel sits right between Transylvania (6.5 Acres) and Henderson County (3.5 Acres) The 3.5 acres in Henderson County has a relatively level and clear build site just on the other side of woody branch. Suitable use would be single family home or place to camp with your family. Enjoy a short walk on the Turkey Pen Trail which takes you to South Mills River and the Pisgah National Forest that is idea for fly fishing, hiking, horseback riding, and mountain biking. Lastly, this parcel is convenient to shopping,

dining, and Asheville Regional Airport.

Take I-26 E/US-74 E and NC-280 W to Turkey Pen Rd in Mills River. Drive down the gravel road about .2 of a Directions:

mile and sign is on the left hand side of road.

**Listing Information** 14

DOM: CDOM: Closed Date: 08/15/2023 12:00:0Slr Contr: 07/07/23 DDP-End Dt: 08/10/2023 \$150,000 UC Dt: Closed Price:

> ©2023 Canopy MLS. All rights reserved. Information herein deemed reliable but not quaranteed. Generated on 09/01/2023 12:24:54 PM The listing broker's offer of compensation is made only to participants of the MLS where the listing is filed

MLS#: 4043604

Turkey Pen Rd, Hendersonville, NC 28759

Price: **\$150,000** 

Turkey Pen Rd is a dead end road where the Turkey Pen trailhead is located. 5-10 min walk from acreage.

**South Mills River Trail located** at the end of Turkey Pen Rd.

Welcome to Turkey pen (Pisgah National Forest)

**Turkey Pen State Forest Road** 

**Woody Branch Potential Driveway.** 

Potential Driveway up to relatively level build site. Build Site is flagged.

**Build Site on 3.5 acres in Henderson County**